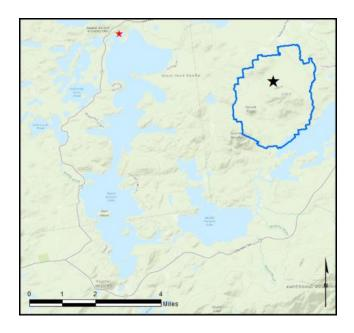
Upper Saranac Lake

AIS intercepted: 7 Boats inspected: 2,190 Number of visitors: 4,564 Boats failing inspection: 2.7%

Dates of operation: May 29 – October 11 Total number of days covered: 125 Weekly coverage: 7 days Visitors showing spread prevention awareness: 92% Number of previously visited waterways: 92

AlS present in waterbody: Eurasian watermilfoil, variable-leaf milfoil Stewardship history: 2001 - 2004, 2014 - present Partnership: Upper Saranac Lake Association, Upper Saranac Foundation



		Boat Type									total #	total #
Watercraft											boats	boats
	Barge	Canoe	Dock	Kayak	Motor	PWC	Row	Sail	SUP	Wind	observed	inspected
# boats observed	1	204	4	187	1688	132	2	20	26	1	2265	2190
percentage of total boats	0.04%	9%	0.2%	8%	75%	6%	0.1%	1%	1%	0.04%	100%	97%

Boats observed at launch, including those not inspected. PWC=personal watercraft, SUP=stand-up paddleboard, Wind=windsurfer.

total #	orga	anisms fo	und	total	# boats	# boats	# of	% of inspected	% of inspected
visitors	entering	leaving	roadside	organisms	dirty	w/AIS	inspections	-	boats w/AIS
4564	24	52		76	59	7	2190	2.7%	0.3%
						. /		2.770	0.570

Boats dirty = watercraft with any organic material, invasive, non-invasive or unknown.

					AIS spr	ead prev	ention	awarene	ess			# groups
Visitor Responses	yes	Inspect	Wash	Drain	Bait	LW	Dry	Decon	same lake	first/frozen	didn't ask	asked
# groups	1629	740	415	340	4	38	318	229	325	132	231	1777
percentage of total groups asked	92%	42%	23%	19%	0.2%	2%	18%	13%	18%	7%	NA	

Yes = showed AIS spread prevention awareness; Drain = drained bilge; Bait = emptied bait bucket/disposed of bait; LW = drained livewell; Dry = dried boat; Decon = visited decon station; Same Lake = boat only goes in this lake; First/Frozen = first launch of the season or frozen boat.

			C	Organis	т Туре	;				total	% of inspected
Organisms Removed	Non-invasive	CLP*	HYD*	EWM*	VLM*	QUA*	SWF*	WC*	ZM*	# AIS	boats w/AIS
# organisms	69	1	0	4	1	0	0	0	1	7	0.3%
percentage of total orgs	91%	1%	0%	5%	1%	0%	0%	0%	1%		

Non-invasive = native aquatic or terrestrial material; CLP = curly-leaf pondweed; HYD = hydrilla; EWM = Eurasian watermilfoil; VLM = variable-leaf milfoil; QUA = quagga mussel; SWF = spiny waterflea; WC= water chestnut; ZM = zebra mussel; */AIS = aquatic invasive species.



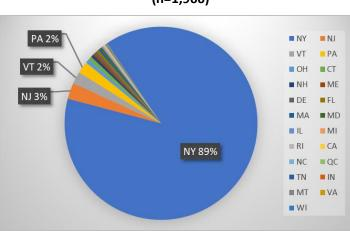
Aquatic Invasive Species Intercepted by Stewards	# found on boats launching	Previous Waterway	# found on boats retrieving	Previous Waterway
curly-leaf pondweed	1	St. Lawrence River (1)	0	N/A
Eurasian watermilfoil	4	Chateaugay Lake (1), Chazy Lake (1), Lake Champlain (1), St. Lawrence River (1)	0	N/A
variable-leaf milfoil	1	Lower Saranac Lake (1)	0	N/A
zebra mussel	1	Keuka Lake (1)	0	N/A
Totals	7		0	

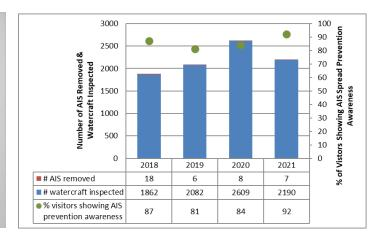
Previous Waterways for Launching Boats	# visits	Previou
SAME LAKE - PREVIOUS VISIT	475	Chazy La
NONE	418	Floodwo
Lower Saranac Lake	63	Fourth La
RENTAL	46	Hudson F
Lake Flower	37	Little Wo
Lake Champlain	35	Mohawk
Lake Placid	34	Raquette
NOT ASKED	28	Atlantic C
Tupper Lake	25	Lake Erie
Chateaugay Lake	16	Long Lake
Fish Creek Ponds	16	Polliwog
Upper St. Regis Lake	14	Brant Lak
Buck Pond (Rainbow Lake/Lake Kushaqua)	10	Candlew
Lake Dunmore, Salisbury, VT	10	Carry Fal
UNKNOWN (boater doesn't know)	10	Cascade
Church Pond (Franklin County)	9	Keuka La
Hoel Pond	9	Lake Aba
Lake Ontario	9	Lake Loui
Little Clear Pond	9	Meachan
Lower St. Regis Lake	9	Oneida L
Middle Saranac Lake	9	Sagamor
St. Lawrence River	9	Silver Lak
Lake Clear	8	Beltzville
Follensby Clear Pond	7	Blake Fal
Raquette River, NY	7	Blue Mou
Schroon Lake	6	Canadara
Taylor Pond (Clinton County)	6	Chamber
Big Moose Lake	5	Colonie F
Cranberry Lake	5	Connecti
Lake George	5	Forked La
Long Lake	5	Franklin I
Second Pond	5	Grass Riv
Adirondacks (unspecified)	4	Harris La

Previous Waterways for Launching Boats	# visits
Chazy Lake	4
Floodwood Pond	4
Fourth Lake	4
Hudson River	4
Little Wolf Pond	4
Mohawk River	4
Raquette Lake	4
Atlantic Ocean	3
Lake Erie	3
Long Lake (Oneida County)	3
Polliwog Pond (Franklin County)	3
Brant Lake	2
Candlewood Lake, Brookfield, CT	2
Carry Falls Reservoir	2
Cascade Lake (Essex County)	2
Keuka Lake	2
Lake Abanakee (Hamilton County)	2
Lake Louise Marie (Sullivan County)	2
Meacham Lake	2
Oneida Lake	2
Sagamore Lake (Hamilton County)	2
Silver Lake (Clinton County)	2
Beltzville Lake, Beltzville State Park, PA	1
Blake Falls Reservoir	1
Blue Mountain Lake	1
Canadarago Lake	1
Chambers Lake, West Caln Township, PA	1
Colonie Reservoir (Saratoga County)	1
Connecticut River	1
Forked Lake	1
Franklin Falls Pond (Franklin County)	1
Grass River Flow (St Lawrence County)	1
Harris Lake (Essex County)	1

Previous Waterways for Launching Boats	# visits
Higley Falls Reservoir	1
Hinckley Reservoir	1
Honeoye Lake	1
Indian Lake (Dutchess County)	-
Kayuta Lake (Oneida County)	
Kiwassa Lake	
Lake Colby	
Lake Massasecum, Bradford, NH	
Lake Saint Catherine, Poultney, VT	
Lake Winnipesaukee, Alton, NH	
Little Tupper Lake	
Moon Lake (Jefferson County)	
Moose Pond (Hamilton County)	
Niagara River, NY	
North Sandy Pond (Jefferson County)	
Osgood Pond	
Paradox Lake	
Peconic Bay, NY	
Piseco Lake	
Robinson Pond, Hudson, NH	
Rollins Pond	
Saratoga Lake	
Saratoga River	
Sebago Lake, Standish, ME	
Smith Mountain Lake, Bedford County, VA	
Sodus Bay (Wayne County)	
Star Lake (St Lawrence County)	
Susquehanna River	
Sutton Lake, Eastern, WV	
Thirteenth Lake (Warren County)	
Union Falls Pond (Clinton/Franklin Counties)	
unspecified lake in New York	
Wagamons Pond, Milton, DE	
Total	146







State of Motorized Boat Registration



