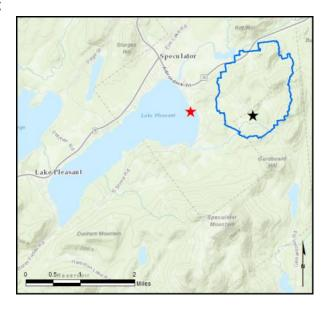
## **AWI Partner Program Reports**

## Lake Pleasant

AlS intercepted: 0 Boats inspected: 1,881 Number of visitors: 2,517 Boats failing inspection: 0.3%

Dates of operation: May 31 – October 10 (Pavilion) Total number of days covered: 98 (Pavilion) Weekly coverage: 5-7 days (Pavilion) Visitors showing spread prevention awareness: 67% Number of previously visited waterways: 85

AlS present in waterbody: spiny waterflea Stewardship history: 2016 - present Partnership: Town of Lake Pleasant, Lake Pleasant Shoreowners Association



	Boat Type										total #	total #
Watercraft											boats	boats
	Barge	Canoe	Dock	Kayak	Motor	PWC	Row	Sail	SUP	Wind	observed	inspected
Camp of the Woods	0	0	0	0	61	52	0	0	0	0	113	111
percentage of total boats	0%	0%	0%	0%	54%	46%	0%	0%	0%	0%	100%	98%
Lake Pleasant Marine	0	0	0	0	91	22	0	1	0	0	114	114
percentage of total boats	0%	0%	0%	0%	80%	19%	0%	1%	0%	0%	100%	100%
Pavilion Launch	0	216	1	1329	31	30	7	3	50	0	1667	1656
percentage of total boats	0%	13%	0.1%	80%	2%	2%	0.4%	0.2%	3%	0%	100%	99%
total	0	216	1	1329	183	104	7	4	50	0	1894	1881
percentage of total boats	0%	11%	0.1%	70%	10%	5%	0.4%	0.2%	3%	0%	100%	99%

Boats observed at launch, including those not inspected. PWC=personal watercraft, SUP=stand-up paddleboard, Wind=windsurfer.

	total # o		anisms fo	und	total	# boats	# boats	# of	% of inspected	% of inspected	
	visitors	entering	leaving	roadside	organisms	dirty	w/AIS	inspections	boats dirty	boats w/AIS	
Camp of the Woods	201	0			0	0	0	111	0%	0%	
Lake Pleasant Marine	268	0	1		1	1	0	114	0.9%	0%	
Pavilion Launch	2048	3	2		5	5	0	1656	0.3%	0%	
total	2517	3	3	0	6	6	0	1881	0.3%	0%	

Boats dirty = watercraft with any organic material, invasive, non-invasive or unknown.

	AIS spread prevention awareness												
Visitor Responses	yes	Inspect	Wash	Drain	Bait	LW	Dry	Decon	same lake	first/frozen	didn't ask	# groups asked	
Camp of the Woods	99	8	87	39	5	5	44	7	5	1	7	101	
percentage of total groups asked	98%	8%	86%	39%	5%	5%	44%	7%	5%	1%	NA		
Lake Pleasant Marine	3	0	0	0	0	0	0	2	1	0	111	3	
percentage of total groups asked	100%	0%	0%	0%	0%	0%	0%	67%	33%	0%	NA		
Pavilion Launch	499	81	177	22	0	0	191	10	88	78	41	788	
percentage of total groups asked	63%	10%	22%	3%	0%	0%	24%	1%	11%	10%	NA		
total	601	89	264	61	5	5	235	19	94	79	159	892	
percentage of total groups asked	67%	10%	30%	7%	1%	1%	26%	2%	11%	9%	NA		

Yes = showed AIS spread prevention awareness; Drain = drained bilge; Bait = emptied bait bucket/disposed of bait; LW = drained livewell; Dry = dried boat; Decon = visited decon station; Same Lake = boat only goes in this lake; First/Frozen = first launch of the season or frozen boat.



		Organism Type											
Organisms Removed	Non-invasive	CLP*	HYD*	EWM*	VLM*	QUA*	SWF*	WC*	ZM*	total # AIS	boats w/AIS		
Camp of the Woods	0	0	0	0	0	0	0	0	0	0	0%		
percentage of total orgs	0%	0%	0%	0%	0%	0%	0%	0%	0%				
Lake Pleasant Marine	1	0	0	0	0	0	0	0	0	0	0%		
percentage of total orgs	100%	0%	0%	0%	0%	0%	0%	0%	0%				
Pavilion Launch	5	0	0	0	0	0	0	0	0	0	0%		
percentage of total orgs	100%	0%	0%	0%	0%	0%	0%	0%	0%				
total	6	0	0	0	0	0	0	0	0	0	0%		
percentage of total orgs	100%	0%	0%	0%	0%	0%	0%	0%	0%				

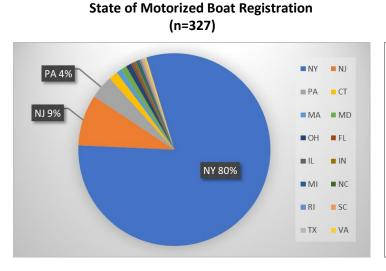
Non-invasive = native aquatic or terrestrial material; CLP = curly-leaf pondweed; HYD = hydrilla; EWM = Eurasian watermilfoil; VLM = variable-leaf milfoil; QUA = quagga mussel; SWF = spiny waterflea; WC= water chestnut; ZM = zebra mussel; \*/AIS = aquatic invasive species.

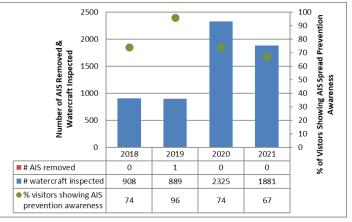
NONE SAME LAKE - PREVIOUS VISIT Lewey Lake (Hamilton County) Piseco Lake Sacandaga Lake Creat Gauge Lake	513 294 37 37 35 30 29	Ind Ka Lal Lal
Lewey Lake (Hamilton County) Piseco Lake Sacandaga Lake	37 37 35 30	La La Lit
Piseco Lake Sacandaga Lake	37 35 30	La Lit
Sacandaga Lake	35 30	Lit
0	30	
Current Consumptions Labor		
Great Sacandaga Lake	29	Mi
RENTAL		Nie
UNKNOWN (boater doesn't know)	23	Sa
Mason Lake (Hamilton County)	15	Ca
NOT ASKED	15	Fo
Good Luck Lake (Hamilton County)	12	Ku
Lake Algonquin (Hamilton County)	12	La
Oxbow Lake (Hamilton County)	12	La
Sacandaga River	12	La
Blue Mountain Lake	9	Lit
Indian Lake (Hamilton County)	8	Lit
Shenandoah River, VA	8	Lo
Delaware River	7	Lo
Jessup River (Hamilton County)	6	Lo
Lake Abanakee (Hamilton County)	6	Ma
Ampersand Lake (Franklin County)	5	M
North-South Lake (Greene County)	5	RE
Efner Lake (Saratoga County)	4	Ro
Hudson River	4	Scl
Mohawk River	4	Sc
Round Lake (Saratoga County)	4	Sp
unspecified lake in New York	4	Su
Cedar River Flow (Hamilton County)	3	Th
Conestoga River, PA	3	Th
Glen Lake (Warren County)	3	W
Harris Lake (Essex County)	3	At

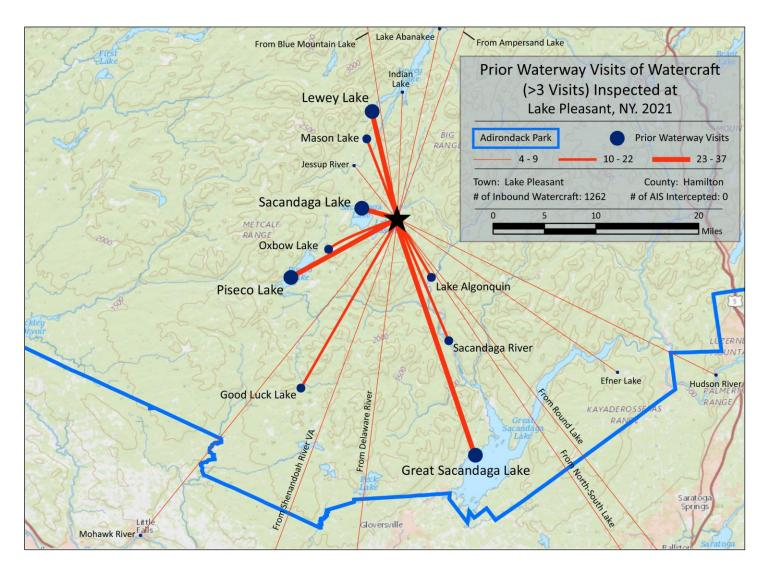
Previous Waterways for Launching Boats	# visits
Indian Lake (Franklin County)	3
Kayaderosseras Creek (Saratoga County)	3
Lake Eaton	3
Lake Luzerne (Warren County)	3
Little Lake (Fulton County)	3
Minerva Lake (Essex County)	3
Nicks Lake (Herkimer County)	3
Saratoga Lake	3
Catlin Lake (Essex/Hamilton Counties)	2
Fourth Lake	2
Kunjamuk River, NY	2
Lake Adirondack (Hamilton County)	2
Lake George	2
Lake Lonely (Saratoga County)	2
Little Lake, Wells, VT	2
Little Tupper Lake	2
Long Lake	2
Long Lake (Oneida County)	2
Loon Lake (Franklin County)	2
Mayfield Lake (Fulton County)	2
Megunticook Lake, Camden, ME	2
REFUSED TO ANSWER	2
Rockwood Lake (Fulton County)	2
Schroon Lake	2
Schroon River, NY	2
Spy Lake (Hamilton County)	2
Susquehanna River	2
Thirteenth Lake (Warren County)	2
Thompsons Lake (Albany County)	2
Wallkill River, NJ	2
Atlantic Ocean	1

Previous Waterways for Launching Boats	# visits
Beardsley Lake (Herkimer County)	1
Blue Marsh Lake, Berks, PA	1
Bog River, NY	1
Browns Tract Pond	1
Budd Lake, Mount Olive Township, NJ	1
Caroga Lake	1
Cayuga Lake	1
Cazenovia Lake	1
Chenango Lake (Chenango County)	1
Chubb River	1
Colebrook River Lake, CT	1
Connecticut River	1
Fulton Chain of Lakes (unspecified)	1
Great South Bay	1
Honeoye Lake	1
Labrador Pond (Onondaga County)	1
Lake Erie	1
Lake Hopatcong, Jefferson, NJ	1
Lily Pond (Warren County)	1
Little Seneca Lake, Germantown, MD	1
Monksville Reservoir, Passaic County, NJ	1
Norris Lake, TN	1
Peck Lake (Fulton County)	1
Raquette Lake	1
Rollins Pond	1
Round Lake (Essex County)	1
Round Lake (Hamilton County)	1
Seneca River	1
South Pond (Hamilton County)	1
Spruce Lake (Hamilton County)	1
Stewarts Bridge Reservoir	1
Total	1262











www.adkwatershed.org