Tupper Lake

AIS intercepted: 1 Boats inspected: 1,511 Number of visitors: 2,795 Boats failing inspection: 0.2%

Dates of operation: May 26 – October 9 **Total number of days covered:** 136

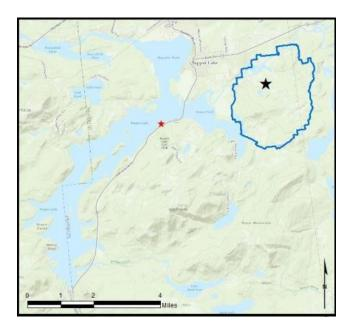
Weekly coverage: 7 days

Visitors showing spread prevention awareness: 39%

Number of previously visited waterways: 19

AIS present in waterbody: variable-leaf milfoil

Stewardship history: 2009 - present



| | | Boat Type | | | | | | | | | | total # |
|---------------------------|-------|-----------|------|-------|-------|-----|-----|------|------|------|----------|-----------|
| Watercraft | | | | | | | | | | | boats | boats |
| | Barge | Canoe | Dock | Kayak | Motor | PWC | Row | Sail | SUP | Wind | observed | inspected |
| # boats observed | 1 | 35 | 2 | 57 | 1349 | 86 | 0 | 2 | 1 | 0 | 1533 | 1511 |
| percentage of total boats | 0.1% | 2% | 0.1% | 4% | 88% | 6% | 0% | 0.1% | 0.1% | 0% | 100% | 99% |

Boats observed at launch, including those not inspected. PWC=personal watercraft, SUP=stand-up paddleboard, Wind=windsurfer.

| total # | organisms found | | | total | # boats | # boats | # of | % of inspected | % of inspected |
|----------|-----------------|---------|----------|-----------|---------|---------|------|----------------|----------------|
| visitors | entering | leaving | roadside | organisms | dirty | | | • | boats w/AIS |
| 2795 | 1 | 2 | 0 | 3 | 3 | 1 | 1511 | 0.2% | 0.1% |

Boats dirty = watercraft with any organic material, invasive, non-invasive or unknown.

| | AIS spread prevention awareness | | | | | | | | | # groups | | |
|----------------------------------|---------------------------------|---------|------|-------|------|------|-----|-------|-----------|--------------|------------|-------|
| Visitor Responses | yes | Inspect | Wash | Drain | Bait | LW | Dry | Decon | same lake | first/frozen | didn't ask | asked |
| # groups | 550 | 20 | 48 | 16 | 7 | 6 | 20 | 18 | 414 | 121 | 56 | 1407 |
| percentage of total groups asked | 39% | 1% | 3% | 1% | 0.5% | 0.4% | 1% | 1% | 29% | 9% | NA | |

Yes = showed AIS spread prevention awareness; Drain = drained bilge; Bait = emptied bait bucket/disposed of bait; LW = drained livewell; Dry = dried boat; Decon = visited decon station; Same Lake = boat only goes in this lake; First/Frozen = first launch of the season or frozen boat.

| Organisms Removed | Organism Type | | | | | | | | | total | % of inspected |
|--------------------------|---------------|-----|------|------|------|------|------|-----|-----|-------|----------------|
| | Non-invasive | BN* | CLP* | HYD* | EWM* | VLM* | SWF* | WC* | ZM* | # AIS | boats w/AIS |
| # organisms | 2 | 0 | 0 | 0 | 0 | 1 | 0 | 0 | 0 | 1 | 0.1% |
| percentage of total orgs | 67% | 0% | 0% | 0% | 0% | 33% | 0% | 0% | 0% | | |

Non-invasive = native aquatic or terrestrial material; BN = brittle naiad; CLP = curly-leaf pondweed; HYD = hydrilla; EWM = Eurasian watermilfoil; VLM = variable-leaf milfoil; SWF = spiny/fishhook waterflea; WC= water chestnut; ZM = zebra mussel; */AIS = aquatic invasive species.



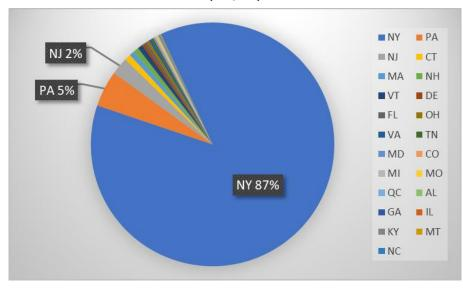
| Aquatic Invasive Species Intercepted by Stewards | # found on boats launching | Previous Waterway | # found on boats retrieving | Previous Waterway |
|--|----------------------------|-------------------|-----------------------------|-------------------|
| variable-leaf milfoil | 0 | N/A | 1 | Tupper Lake (1) |
| Totals | 0 | | 1 | |

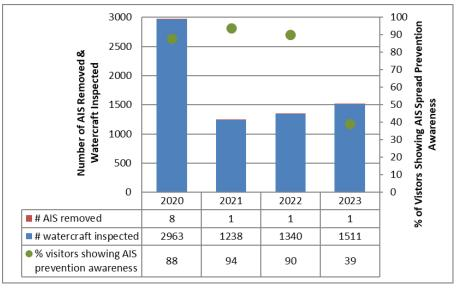
| Previous Waterways for Launching Boats | # visits |
|--|----------|
| SAME LAKE - PREVIOUS VISIT | 591 |
| NONE | 429 |
| NOT ASKED | 28 |
| Lake Champlain | 8 |
| Upper Saranac Lake | 8 |
| Long Lake | 7 |
| St. Lawrence River | 5 |
| Cranberry Lake | 4 |
| Lake Flower | 3 |

| 2 |
|---|
| 2 |
| |
| 2 |
| 1 |
| 1 |
| 1 |
| 1 |
| 1 |
| |

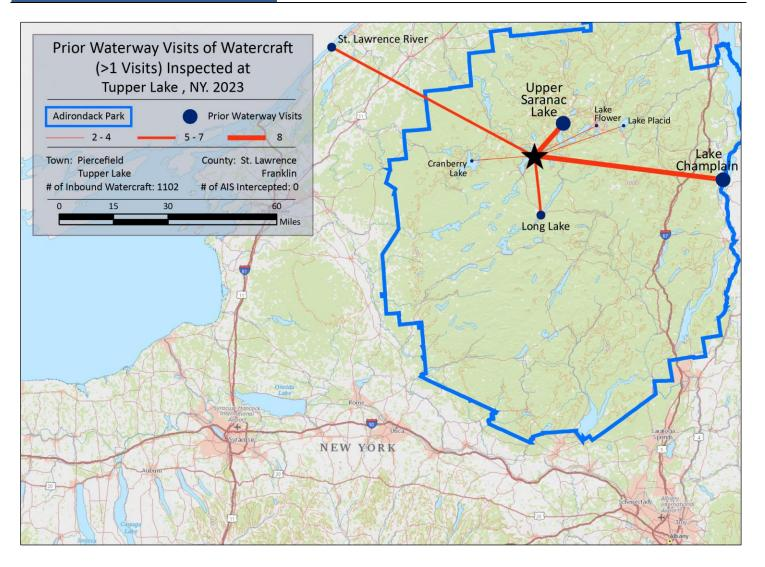
| Previous Waterways for Launching Boats | # visits |
|--|----------|
| Lake George | 1 |
| Long Pond St. Regis Canoe Area (Franklin Cou | 1 |
| Lower Saranac Lake | 1 |
| North Sandy Pond (Jefferson County) | 1 |
| Oneida Lake | 1 |
| REFUSED TO ANSWER | 1 |
| Second Pond | 1 |
| Star Lake (St Lawrence County) | 1 |
| Total | 1102 |

State of Motorized Boat Registration (n=1,184)











Tupper Lake Boat Launch

