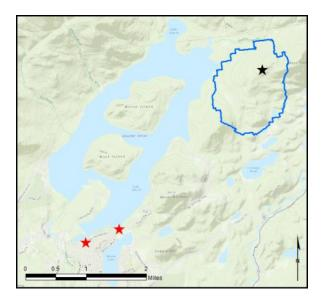
Lake Placid

AlS intercepted: 4 Boats inspected: 4,279 Number of visitors: 9,093 Boats failing inspection: 4.0% Decontaminations performed: 23

Dates of operation: May 28 – October 10 Total number of days covered: DEC Launch 109 Village Launch 73

Weekly coverage: 5-7 days Visitors showing spread prevention awareness: 88% Number of previously visited waterways: 74

AIS present in waterbody: variable-leaf milfoil Stewardship history: 2002 - present Partnership: Shore Owners' Association of Lake Placid



Boat Type									total #	total #		
Watercraft	Barge	Canoe	Dock	Kayak	Motor	PWC	Row	Sail	SUP	Wind	boats observed	boats inspected
DEC Launch	4	225	5	1441	1909	0	4	2	256	0	3846	3359
percentage of total boats	0%	6%	0%	37%	50%	0%	0%	0%	7%	0%	100%	87%
Village Launch	0	118	0	379	347	0	5	0	93	0	942	920
percentage of total boats	0%	13%	0%	40%	37%	0%	1%	0%	10%	0%	100%	98%
total	4	343	5	1820	2256	0	9	2	349	0	4788	4279
percentage of total boats	0%	7%	0%	38%	47%	0%	0%	0%	7%	0%	100%	89%

Boats observed at launch, including those not inspected. PWC=personal watercraft, SUP=stand-up paddleboard, Wind=windsurfer.

	total # organisms found			total	# boats # boats		# of	% of inspected	% of inspected		
	visitors	entering	leaving	roadside	organisms	dirty	w/AIS	inspections	boats dirty	boats w/AIS	
DEC Launch	7717	123	53		176	171	4	3359	5.1%	0.1%	
Village Launch	1376	0	0		0	0	0	920	0%	0%	
total	9093	123	53		176	171	4	4279	4.0%	0.1%	

Boats dirty = watercraft with any organic material, invasive, non-invasive or unknown.

	AIS spread prevention awareness										# groups	
Visitor Responses	yes	Inspect	Wash	Drain	Bait	LW	Dry	Decon	same lake	first/frozen	didn't ask	asked
DEC Launch	2046	1573	921	916	8	20	1552	30	76	54	509	2340
percentage of total groups asked	87%	67%	39%	39%	0%	1%	66%	1%	3%	2%	NA	
Village Launch	626	319	161	14	0	0	287	0	41	22	9	690
percentage of total groups asked	91%	46%	23%	2%	0%	0%	42%	0%	6%	3%	NA	
total	2672	1892	1082	930	8	20	1839	30	117	76	518	3030
percentage of total groups asked	88%	62%	36%	31%	0%	1%	61%	1%	4%	3%	NA	

Yes = showed AIS spread prevention awareness; Drain = drained bilge; Bait = emptied bait bucket/disposed of bait; LW = drained livewell; Dry = dried boat; Decon = visited decon station; Same Lake = boat only goes in this lake; First/Frozen = first launch of the season or frozen boat.



		C	total	% of inspected						
Organisms Removed	Non-invasive	CLP*	EWM*	VLM*	SWF*	WC*	ZM*	# AIS	boats w/AIS	
DEC Launch	172	0	1	2	0	0	1	4	0.1%	
percentage of total orgs	98%	0%	1%	1%	0%	0%	1%			
Village Launch	0	0	0	0	0	0	0	0	0%	
percentage of total orgs	0%	0%	0%	0%	0%	0%	0%			
total	172	0	1	2	0	0	1	4	0.1%	
percentage of total orgs	98%	0%	1%	1%	0%	0%	1%			

Non-invasive = native aquatic or terrestrial material; CLP = curly-leaf pondweed; EWM = Eurasian watermilfoil; VLM = variable-leaf milfoil; SWF = spiny waterflea; WC= water chestnut; ZM = zebra mussel; */AIS = aquatic invasive species.

Aquatic Invasive Species Intercepted by Stewards	# found on boats launching	Previous Waterway	# found on boats retrieving	Previous Waterway
Eurasian watermilfoil	1	Cayuga Lake (1)	0	N/A
variable-leaf milfoil	2	Lake Flower (2)	0	N/A
zebra mussel	1	Lake Champlain (1)	0	N/A
Totals	4		0	

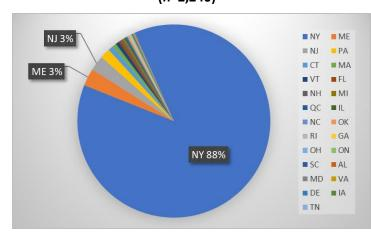
Previous Waterways for Launching Boats	# visits
SAME LAKE - PREVIOUS VISIT	1225
RENTAL	690
NONE	553
Mirror Lake	83
NOT ASKED	65
UNKNOWN (boater doesn't know)	45
Lower Saranac Lake	40
Lake Flower	30
Upper Saranac Lake	25
REFUSED TO ANSWER	23
Lake Champlain	19
Upper St. Regis Lake	11
Follensby Clear Pond	6
Lake Ontario	6
Unspecified Private Owned	6
Atlantic Ocean	5
Buck Pond (Rainbow Lake/Lake Kushaqua)	5
Middle Saranac Lake	5
Cascade Lake (Essex County)	4
Hudson River	4
Lake Clear	4
Long Island Sound	4
Taylor Pond (Clinton County)	4
Fish Creek Ponds	3
Lake Colby	3
Lake Erie	3 3
Lake George	3
Lower St. Regis Lake	3

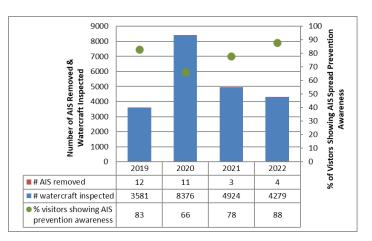
Previous Waterways for Launching Boats	# visits
Niagara River, NY	3
Raquette Lake	3
Second Pond	3
Adirondacks (unspecified)	2
Ausable River	2
Canachagala Lake (Herkimer County)	2
Canandaigua Lake	2
Caroga Lake	22
Chemung River	
Connecticut River	2
Deep Creek Lake, Garrett County, MD	2
Eagle Lake (Essex County)	2
Fern Lake (Clinton County)	2
Lake Sunapee, Sunapee, NH	2 2 2 2 2 2 2 2 2 2 2 2 2 2 2
Otisco Lake	2
Piseco Lake	2
Rollins Pond	2
Round Lake (Saratoga County)	
Saranac Chain of Lakes (unspecified)	2
Schroon Lake	2
Seneca Lake	2
Silver Lake (Clinton County)	
St. Lawrence River	2
Big Moose Lake	1
Black Lake (St Lawrence County)	1
Blue Mountain Lake	1
Brantingham Lake (Lewis County)	1
Candlewood Lake, Brookfield, CT	1

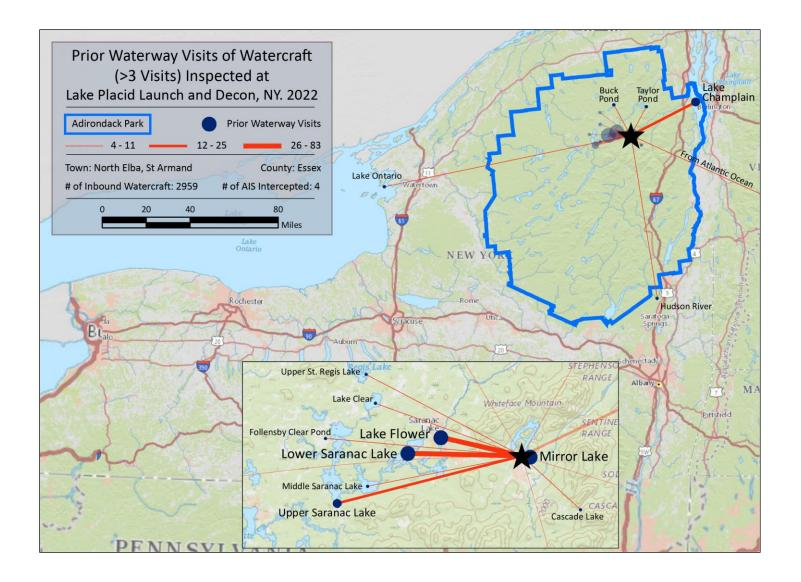
Previous Waterways for Launching Boats	# visits
Carter Pond (Warren County)	1
Cayuga Lake	1
Chase Lake (Lewis County)	1
Erie Canal	1
Fourth Lake	1
Great Sacandaga Lake	1
Gulf of Mexico	1
Higley Falls Reservoir	1
Housatonic River	1
Kayuta Lake (Oneida County)	1
Kiwassa Lake	1
Lake Lillinonah, Brookfield, CT	1
Lake Onawa, Northeast Piscataquis, ME	1
Lake Ozonia (St Lawrence County)	1
Long Lake	1
Long Lake (Oneida County)	1
Long Pond St. Regis Canoe Area (Franklin)	1
Meacham Lake	1
Moose Pond Campground (Essex County)	1
Oneida Lake	1
Raquette River, NY	1
Sacandaga Lake	1
Saranac River	1
Saratoga Lake	1
Squam Lake, Holderness, NH	1
Star Lake (St Lawrence County)	1
Tupper Lake	1
unspecified lake in Tennessee	1
Total	2959



State of Motorized Boat Registration (n=2,240)









www.adkwatershed.org